

Source: Ecomare/Salko de Wolf Den Hoorn Texel

# Marine mammals and underwater sound

Ministry of Infrastructure and Water Management

Wozep tussenstandbijeenkomst 14 February 2023

Niels Kinneging Aylin Erkman Marije Siemensma





#### North Sea marine mammals



Harbour seal



Dwarf minke whale



White-beaked dolphin



Harbour porpoise



Grey seal

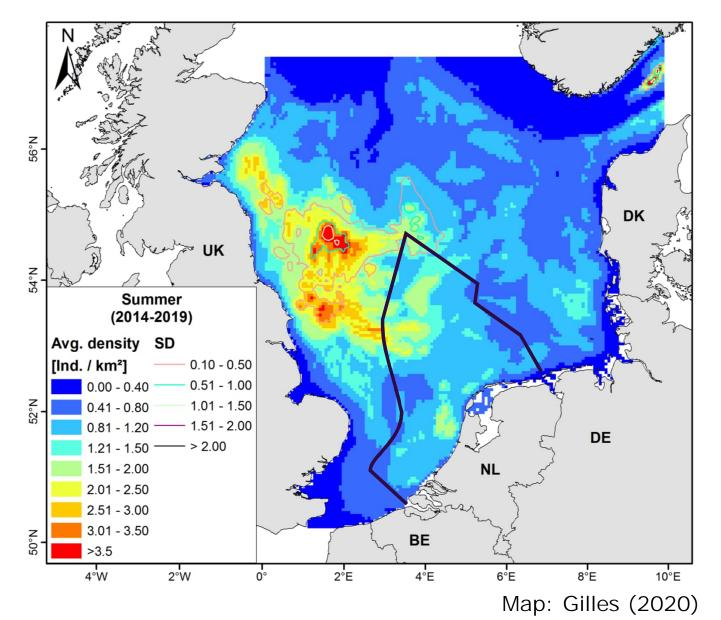


Common dolphin

All images: Wikipedia



Bottlenose dolphin



#### Harbour porpoise North Sea

Estimated population (KEC4.0)

North Sea: ~370 000 Dutch part: ~63 000



Source: Ecomare/Salko de Wolf Den Hoorn Texel



### Wind at Sea Ecological Programme

- Governmentally funded programme
- Direct and indirect effects 'wind at sea' (beyond 2030)
- Effects of mitigation
- > Knowledge on ecological effects
- Reduce uncertainties
  - Ecological
  - Financial





> Piling

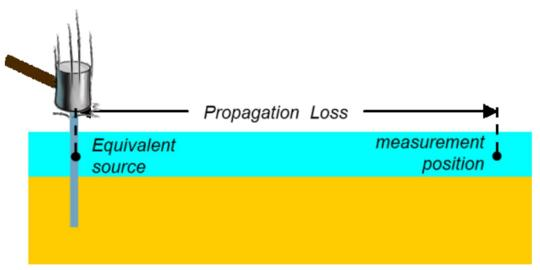


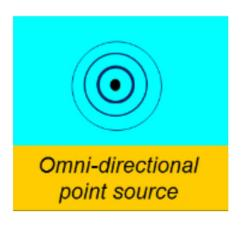
Source: VanOord b.v., Rotterdam

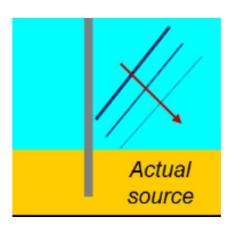


> Piling

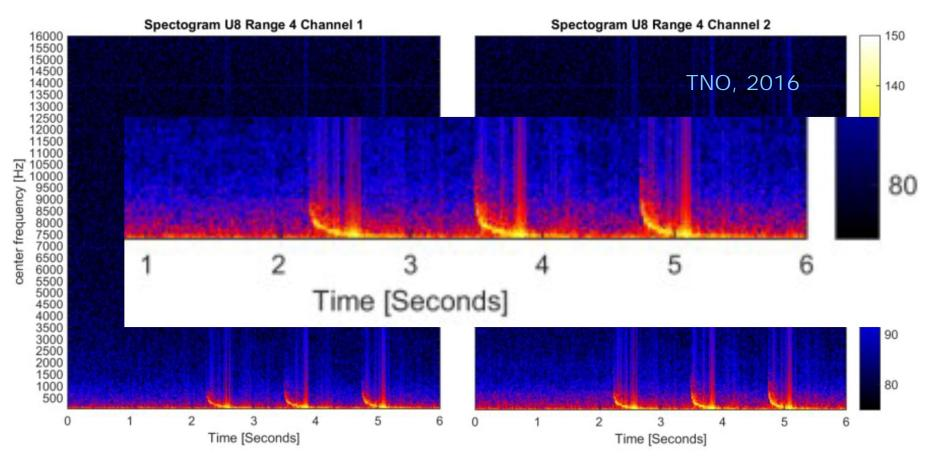
Source description







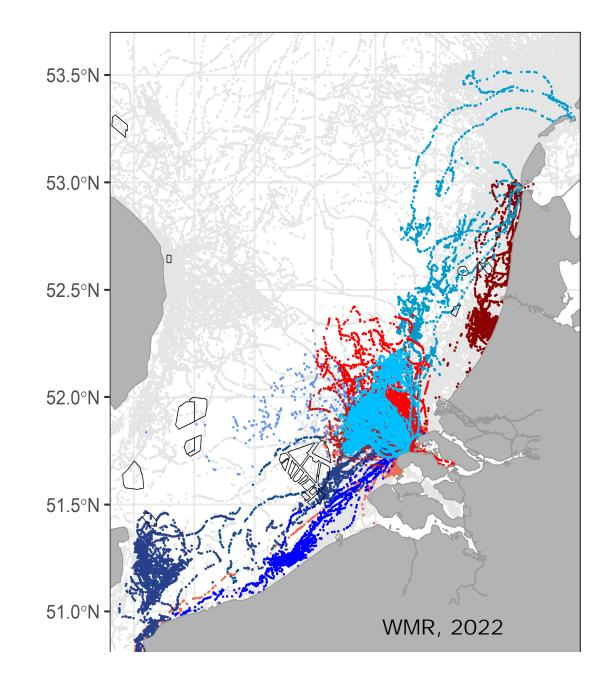






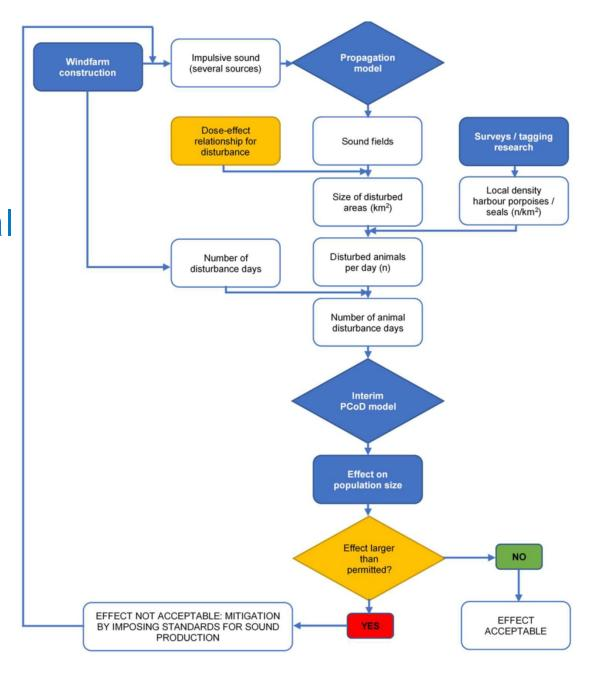
- Piling
- Source description
- Sound propagation
- > Future construction techniques
  - Vibro piling
  - Blue piling
  - other

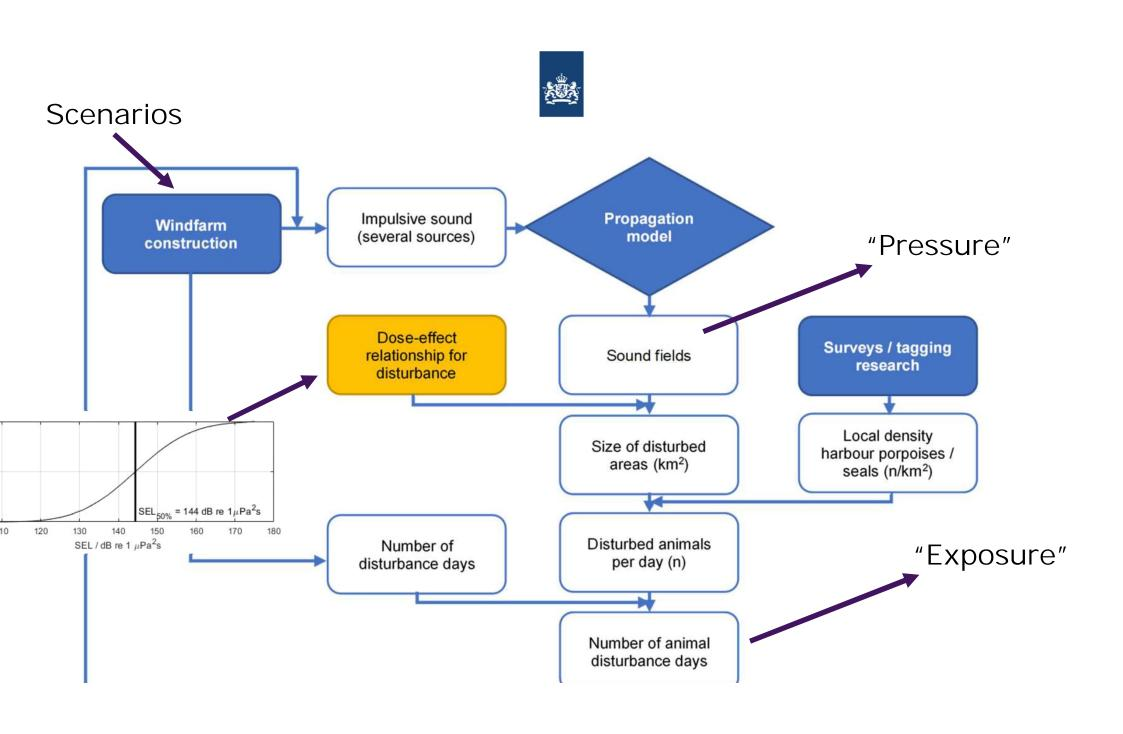
- > Piling
- > Injury (PTS & TTS)
- Displacement
  - Example grey seal
- Habitat loss
  - Temporary?
  - Permanent?

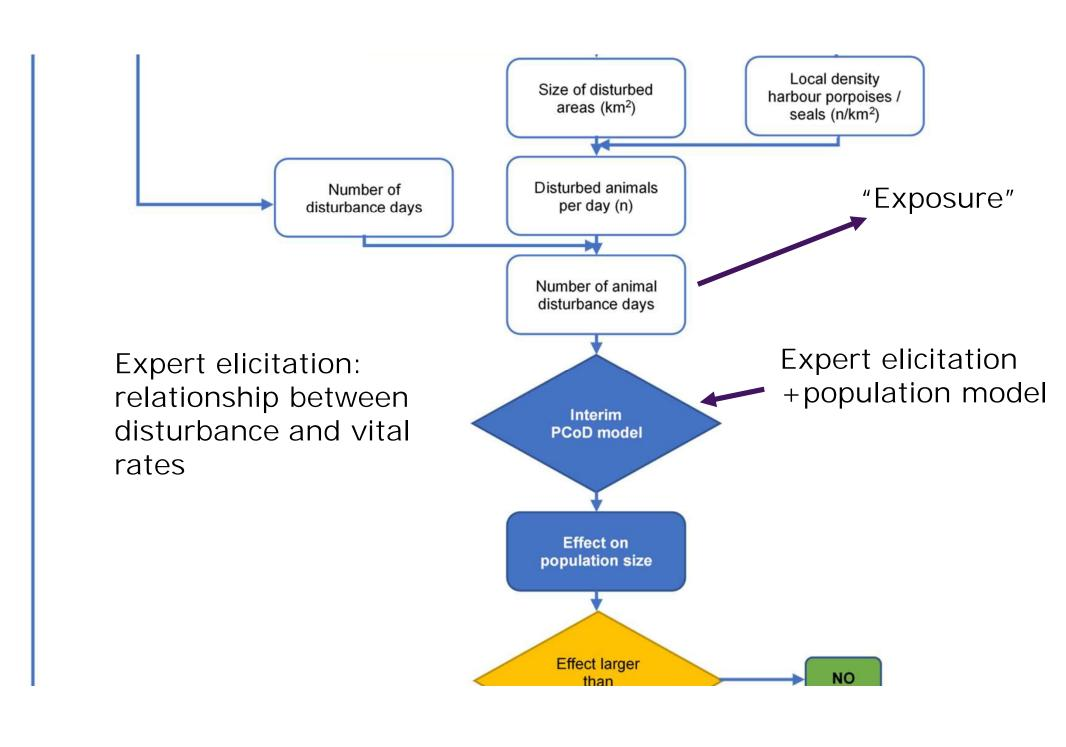


Framework for Assessing Ecological and Cumulative Effects of offshore wind development on marine life

KEC4.0









### Operational wind farms

- Noise from wind turbines
- Service vessels
- Change of habitat
  - Food
  - Nature development
  - Other activities (e.g. solar energy)



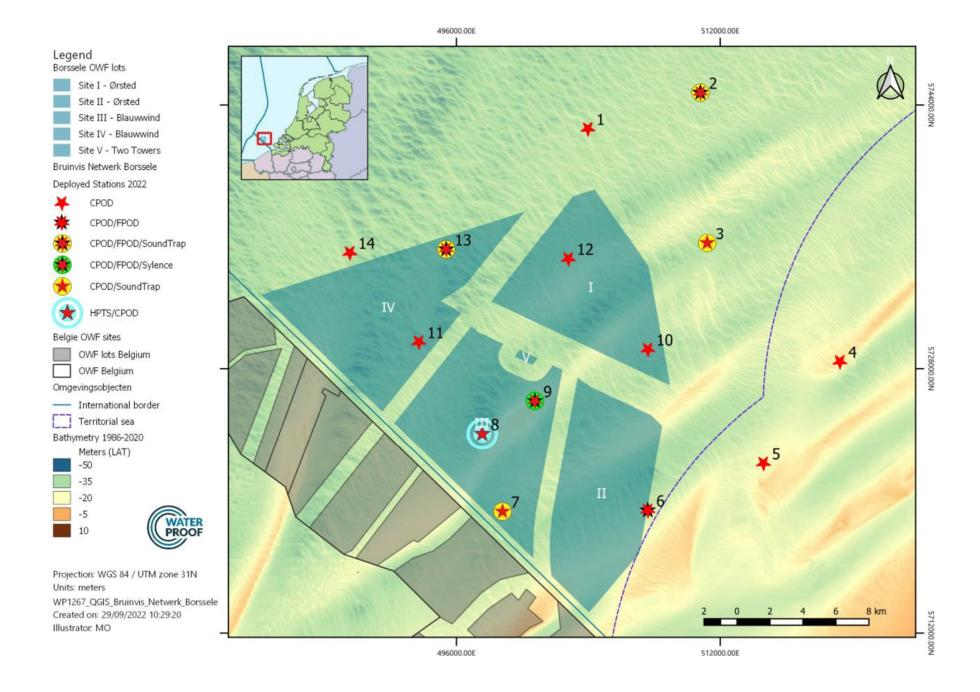
### Bruinvisnetwerk Borssele, BNB (2021-2025)














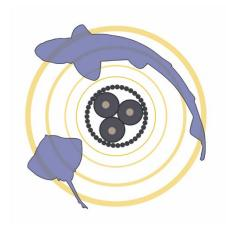
### Research questions BNB

- Presence and habitat use of Harbour Porpoise
  - Presence/abundance near Borssele versus reference area
  - Spatio-temporal variations
    - Observations
    - Link to activities
  - Analysis sounds by HP inside and outside area
  - Link observations to activity of porpoise (feeding buzz, communication)
  - Is Borssele site a suitable foraging area?
  - Translation to other areas for Offshore wind





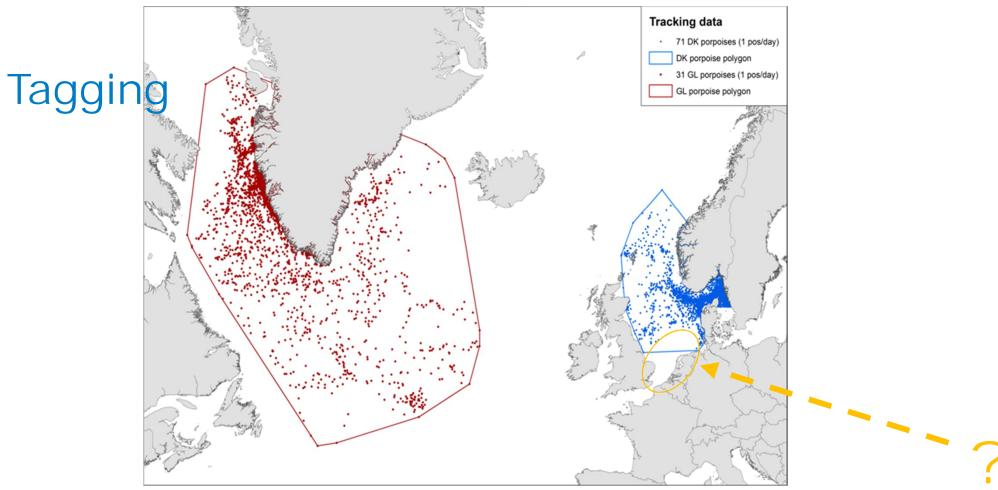
## Opstappers



ElasmoPower







Recorded satellite positions of 71 harbour porpoises tagged in Denmark (blue dots) and 31 in West Greenland (red dots). Black contour: southern North Sea. Adapted from Nielsen et al. (2018).



### Working plan

- > Research design such that <u>every</u> tagged porpoise gives information
- Animal welfare is priority
- Fased approach
  - Fase 1: Realistic plan for successful tagging in the North Sea
  - Fase 2:
    - Preparation/training
    - Actual tagging of porpoises
  - Fase 3:
    - Data analysis focussed on southern North Sea
    - Reporting
  - Evaluatie fases 1, 2 & 3 (go/no go)
  - Fase 4: follow-up research based on results fases 1 and 2
  - Internal and external communication

